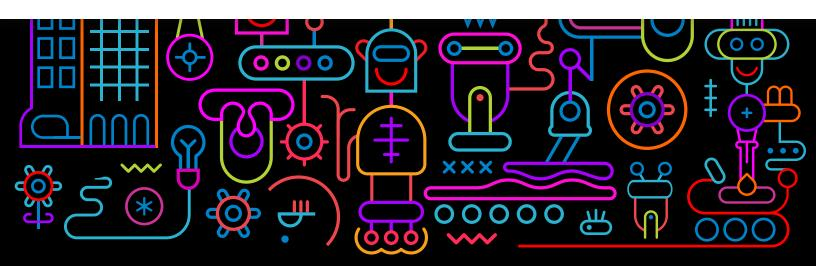


IOT Categorization: Exploring the Need for Standardizing Additional Network Slices

ATIS-I-0000075 | September 2019

ALLIANCE FOR TELECOMMUNICATIONS INDUSTRY SOLUTIONS 1200 G STREET, NW, SUITE 500 WASHINGTON, DC 20005






Abstract

THE BURGEONING GROWTH in the IoT ecosystem — in terms of the number of connected devices globally and total spending on end-point devices and services — is driving a wide range of new uses and requirements on the network infrastructure. Network slicing has been devised as a way to structure a network to support diverse classes of services in a guaranteed way on the same network. This report considers the network requirements across the multidimensional landscape of IoT devices and applications to identify any additional network slice types that may be defined to ensure consistent service quality across operators.

01

Foreword



AS A LEADING TECHNOLOGY and solutions development organization, the Alliance for Telecommunications Industry Solutions (ATIS) brings together the top global ICT companies to advance the industry's business priorities. ATIS' 150 member companies are currently working to address 5G, Smart Cities, illegal robocall mitigation, wireless emergency alerts, artificial intelligence-enabled networks, distributed ledger/blockchain technology, cybersecurity, IoT, emergency services, quality of service, billing support, operations, and much more. These priorities follow a fast-track development lifecycle – from design and innovation through standards, specifications, requirements, business use cases, software toolkits, open source solutions, and interoperability testing.

ATIS is accredited by the American National Standards Institute (ANSI). ATIS is the North American Organizational Partner for the 3rd Generation Partnership Project (3GPP), a founding Partner of the oneM2M global initiative, a member of the International Telecommunication Union (ITU), as well as a member of the Inter-American Telecommunication Commission (CITEL). For more information, visit www.atis.org. Follow ATIS on and on.

Copyright Information

ATIS-I-0000000 Copyright © 2019 by Alliance for Telecommunications Industry Solutions All rights reserved.

Alliance for Telecommunications Industry Solutions 1200 G Street, NW, Suite 500 Washington, DC 20005

No part of this publication may be reproduced in any form, in an electronic retrieval system or otherwise, without the prior written permission of the publisher. For information, contact ATIS at (202) 628-6380. ATIS is online at http://www.atis.org.

Notice of Disclaimer and Limitation of Liability

The information provided in this document is directed solely to professionals who have the appropriate degree of experience to understand and interpret its contents in accordance with generally accepted engineering or other professional standards and applicable regulations. No recommendation as to products or vendors is made or should be implied.

NO REPRESENTATION OR WARRANTY IS MADE THAT THE INFORMATION IS TECHNICALLY ACCURATE OR SUFFICIENT OR CONFORMS TO ANY STATUTE, GOVERNMENTAL RULE OR REGULATION, AND FURTHER, NO REPRESENTATION OR WARRANTY IS MADE OFMERCHANTABILITY OR FITNESS FOR ANY PARTICULAR PURPOSE OR AGAINST INFRINGEMENT OF INTELLECTUAL PROPERTY RIGHTS. ATIS SHALL NOT BE LIABLE, BEYOND THE AMOUNT OF ANY SUM RECEIVED IN PAYMENT BY ATIS FOR THIS DOCUMENT, AND IN NO EVENT SHALL ATIS BE LIABLE FOR LOST PROFITS OR OTHER INCIDENTAL OR CONSEQUENTIAL DAMAGES. ATIS EXPRESSLY ADVISES THAT ANY AND ALL USE OF OR RELIANCE UPON THE INFORMATION PROVIDED IN THIS DOCUMENT IS AT THE RISK OF THE USER.

NOTE - The user's attention is called to the possibility that compliance with this standard may require use of an invention covered by patent rights. By publication of this standard, no position is taken with respect to whether use of an invention covered by patent rights will be required, and if any such use is required no position is taken regarding the validity of this claim or any patent rights in connection therewith. Please refer to [http://www.atis.org/legal/ patentinfo.asp] to determine if any statement has been filed by a patent holder indicating a willingness to grant a license either without compensation or on reasonable and non-discriminatory terms and conditions to applicants desiring to obtain a license.


Contents

ABSTRACT
01: FOREWORD
02: Introduction and Background11
03: Analysis of IoT Device and Application Characteristics
04: Findings and Recommendations45
05: References
06: Appendix

02

Introduction and Background

With network slicing, network functions and resources that are specifically tailored to a vertical market's requirements are logically isolated creating multiple virtual networks on top of a common shared physical infrastructure.



THE INTERNET OF THINGS (IoT) ecosystem continues to expand, supporting a wide range of devices and services. A recent Strategy Analytics report predicts that 38.6 billion devices will be connected by 2025, and 50 billion by 2030. [1] To support this burgeoning growth, networks will need to handle a diverse set of use cases across different industry verticals, including smart cities, automotive, health care, transportation, and industrial automation, to name just a few. These vertical applications will require the underlying network infrastructure to meet a variety of different requirements for functionality (e.g., priority, security) and performance (e.g., latency, availability, mobility, data rates, connection density). For example, applications such as ultra-high-definition (UHD) video and augmented reality require high-speed, high-capacity communications, yet are generally capable of handling medium to high latencies. Other applications, such as autonomous vehicles, require ultra-low latency, ultra-reliable services to guarantee road safety.

To address the diversified service requirements of vertical industries, the concept of network slicing has been developed. A slice is composed of a collection of logical customized network functions that supports the communication service requirements of particular use cases or business models. [2] With network slicing, network functions and resources that are specifically tailored to a vertical market's requirements are logically isolated, creating multiple virtual networks on top of a common shared physical infrastructure. Each slice has a dedicated treatment in terms of performance (e.g., latency, throughput) or functionality (e.g., security, priority). Dynamic end-to-end network slicing enables a model where services expand and contract network resources as traffic demands. [3]

Network slices are categorized into different types according to the abstraction of characteristics of the services they facilitate. The Third Generation Partnership Project (3GPP) has defined four network slice types, as depicted in Table 1: Standardized Slice/Service Types. These slice types are based on the typical characteristics required for use cases and verticals to provide a way for establishing global interoperability for slicing. [4]

Table 1: Standardized Slice/Service Types

Slice Type	Characteristics
Enhanced Mobile Broadband (eMBB)	This slice supports mobile broadband applications such as streaming high-quality video, fast large-file transfer, and real-time gaming.
Ultra-Reliable Low-Latency Communications (URLLC)	This slice type includes applications that require very high reliability and are extremely sensitive to latency, including autonomous driving, drones, augmented/virtual reality, and public safety.
massive Internet of Things (mIoT) Note: Other industry groups use the term mMTC (massive Machine Type Communications) to classify this group of services. [5]	The main application scenarios for this slice type have a high density of heterogeneous devices with massive connectivity requirements. Examples include smart cities, smart grids, intelligent agriculture, and other services where networks need to support massive equipment access sending small data. These applications are not highly sensitive to latency.
V2X	This slice is customized for vehicle-to- everything (V2X) services.

Network slicing enables specialization of the offered services on the same shared infrastructure. The slice/service types defined by various standards and industry organizations address a broad swath of services across different vertical industries. This paper investigates whether any additional network slice types are required. By identifying areas of commonality amongst slices that guarantee the same service characteristics, consistent service quality for a given IoT device used across different operators is enabled.

03

Analysis of IoT Device and Application Characteristics


Performance Characteristics

To provide structure for the analysis, the major IoT application groups are identified and decomposed into further use cases along with the IoT devices used. Key performance characteristics that influence network slice requirements are identified in Table 2: IoT Device and Application Performance Characeristics.

"The goal is to identify areas of commonality amongst slices that will guarantee the same service characteristics, keeping service quality consistent for a given IoT device used across different operators."

Table 2: IoT Device and Application Performance Characteristics

Characteristic	Definition	Range of Values
E2E latency	End-to-end latency, or one-trip-time	Very low < 1 ms
	(OTT) latency, refers to the time it takes from when a data packet is sent from the	Low <10 ms
	transmitting end to when it is received at the receiving entity, (e.g., internet server,	Moderate 10 ms-100 ms
	another device). [6]	High 100 ms-500 ms
		Best effort
Jitter	Measures variation in packet delay over time (ms)	Sensitive Not Sensitive
Data rate	Required bit rate for the application to function correctly. "Data rate" refers to	Very high data rate: ≥ 100 Mbps
	the data volume V that is transmitted	High: 50-100 Mbps
	within a given duration T. With V measured in bits and T in seconds the	Medium: 10-50 Mbps
	data rate D = V/T is a quantity measured in "bits per second."	Low: <10 Mbps
	 Per 3GPP: GBR: The minimum guaranteed bit rate per EPS bearer. Specified independently for uplink and downlink. 	Very low: <100 Kbps
	 MBR: The maximum guaranteed bit rate per EPS bearer. Specified independently 	



Availability	Probability that a system will be operational when a demand is made for service.	Best effort Low: <90%
	Measured as: Uptime / total time (uptime + downtime)	Medium: 90-95% High: 95-99.999% Very high: >99.999%
Criticality	 IoT devices can provide services in situations when failure is not an option: Noncritical Mission critical: Failure by the device can jeopardize enterprise operation and cause significant loss in business and assets Safety critical: Execution failure or 	Noncritical Mission critical Safety critical
Communication direction	 faulty execution by the device could result in injury or loss of human life One-way: Simple devices make one-way service requests while monitoring themselves. Device examples include home appliances, propane tanks, commercial vending machines, portapotties, and garbage cans. Data flows only outward, with "Help me!" messages like "I need to be filled," "I need to be emptied" or "I need to be serviced because of the following diagnostics code."⁸ No message is sent when no servicing is needed (unless a periodic ping of existence is required). Note that while communication is primarily one-way, the device may 	One-way Two-way
	 have ability to download configuration changes and updates to firmware, but this is done less frequently. [8] Two-way: Interactive devices with two-way communication of data. For example, a connected smoke detector must deliver a smoke alarm with absolute certainty. These devices need the network to provide acknowledgements of a received message to enable better fault management and the required level of reliability. [9] 	

Common communication mode	 Common communication mode: Excludes operational maintenance communication such as firmware updates and configuration changes. 	Unicast Multicast Broadcast
	 Unicast: "One-to-one" communication that passes from a single source to a single receiver or destination. 	2.000000
	 Multicast: "One-to-many" technique that sends information from a single source to as many destinations that express a specific interest in receiving it. 	
	• Broadcast: "One-to-all" communication technique that ensures that all the nodes on a network receive the same information.	
Data reporting mode	 Time driven: Machines periodically turn on their sensors and transmitters to transmit the collected data. 	Time driven Query driven
	 Query driven: Devices reply to certain instructions from application servers by transmitting data. 	Event driven Continuous based Hybrid driven
	• Event driven: Devices react to a certain critical query or event.	
	 Continuous-based: Devices send their data continuously to the remote server at a pre-specified rate. 	
	• Hybrid-driven: A combination of the aforementioned four types. [10]	
Mobility (type/ speed)	Maximum relative speed under which the specified reliability should be achieved.	Fixed Pedestrian
	• Fixed	Vehicular
	• Pedestrian: >0-10 km/h	High-speed vehicular
	• Vehicular: 10-120 km/h	Very high speed
	• High-speed vehicular: 120-350 km/h	'
	• Very high speed: 350-500 km/h [11, 7]	
Service continuity	Seamless connectivity service: Service continuity is supported in scenarios where the IoT UEs are mobile and handover (intra/inter-technology) occurs achieving continuous service as the UE moves in-between cells.	Not required Required
Device autonomy (power	IoT devices that are power constrained use batteries or draw power from their	Yes (power constraine No

Connectivity type Priority services (NS/EP)	A personal area network (PAN) is short range, where distances can be measured in meters, such as a wearable fitness tracker device that communicates with an app on a cell phone over BLE. A local area network (LAN) is short to medium range, where distances can be up to hundreds of meters, such as home automation or sensors that are installed within a factory production line that communicate over Wi-Fi with a gateway device that is installed within the same building. A wide area network (WAN) is long range, where distances can be measured in kilometers. Critical Communications Priority Services: Various priority services exist today to support key personnel in their critical communications during a National Security and Emergency Preparedness (NS/EP) condition. In addition to priority voice, these services include priority video and data. Priority signaling/control and priority IP packet transport capabilities have been defined	PAN: Bluetooth, Zigbee, Powerline Ethernet LAN: Wi-Fi WAN: cellular, LPWA, satellite Yes (it would get priority treatment) No (it would not)
Guaranteed service	transport capabilities have been defined in standards to provide preferential treatment for communication by a service user (authorized by the Office of Emergency Communications (OEC)) for NS/EP. [12] In 3GPP, the two resource types— guaranteed bit rate (GBR) and delay- critical GBR—determine if dedicated network resources related to a service- or bearer-level GBR value are permanently allocated. The delay-critical GBR is used for low-latency and high- reliability requirements based on ultra- reliabile low-latency communications	GBR Non-GBR Delayed-critical GBR
	(URLLC). Alarms and alerts from IoT devices that are sensing physical and kinetic events often have high priority. Endpoint devices and/or IoT gateways can decide on QoS requirements based on contextual information (e.g., time of day, volumes, environmental conditions such as rain, snow, earthquake). Allowing the endpoint to establish QoS requirements (e.g., priority) is supported in both IPv4 and IPv6 through a variety of packet options and packet flags, such as type of service (ToS) in IPv4 and flow control in IPv6. [13]	

Security	Security requirements need to factor in the cost of a security failure (e.g., economic, social, environmental), risk of attack, cost of implementation. Key requirements may include:	Medium High
	• Secure boot	
	 Encrypted communication 	
	 For devices that are capable, implementation of security software such as anti-malware, intrusion prevention systems, and even local firewalls 	
	• Device tampering detection [14, 15]	
Lifespan	Some standalone consumer products may have a relatively short lifespan (2-4 years) whereas infrastructure, automotive, and domestic appliance applications need to have stable support for more than a decade (or even longer). This will drive support requirements on the network.	Short: 2-4 years Medium: 4-8 years Long: More than 8 year
Location-based services	Location information from IoT devices is used for a variety of use cases, including inventory management and record keeping, monitoring and protecting assets, maintenance and servicing equipment, as well as security and compliance, and emergency communications.	High accuracy: <10 M Accurate: <150 M Coarse location: >150 N Proximity based Fixed (no LBS needed)
Density (number of devices)	Number of devices per km2 ⁷	High: ≥10,000) Medium: 1,000-10,000 Low: <1,000

Application/IoT device grouping mapping to a network slice

Each application/IoT device grouping is mapped to a network slice, highlighting any areas that may warrant a new slice type. The goal is to identify areas of commonality amongst slices that will guarantee the same service characteristics, keeping service quality consistent for a given IoT device used across different operators.

Smart Cities Applications

Smart city applications use IoT sensors and technology to connect components across a city to derive data and improve the lives of citizens and visitors. These applications are focused on providing greener, safer, and more efficient infrastructure and services. [16]



Smart Parking

Smart parking leverages IoT devices that provide drivers with information such as which parking slot is open and which is occupied. The IoT devices are

installed on each parking slot and send a signal to a nearby receiver, which broadcasts a continuous live update about the availability of all the slots. The collected data will be used to broadcast parking information to a parking guidance system and smartphone app for drivers. [17]

Besides the parking space's location, drivers will get information such as the space's size and even nearby public transportation information if the suggestion is needed. Smart parking provides efficient management of parking facilities with real-time, individual vehicle, individual space data. The solution can keep track of the number of cars in a lot, notify drivers about open spaces, and notify them when their parking time has expired.

Table 3: Smart Parking Characteristics and Network Slice Type

Devices Used	Key Characteristics	Network Slice Type
 Parking sensors: infrared, passive infrared (PIR) Ultrasonic vehicle detection sensors: Individual parking space sensors that gather and transmits information for management, payment, and compliance monitoring 	Latency: best effort Data rate: very low Availability: best effort Mobility: fixed position Density: low	mMTC
• Cameras for monitoring of parking lot occupancy in real time. Image data from the cameras connected to a gateway directly sent to the parking lot's management system.	Latency: moderate Data rate: medium Sensitive to jitter Availability: best effort Mobility: fixed position Density: low	eMBB

Smart Waste Management

It's expensive to send garbage trucks to every waste bin in the city when the containers are empty. Cities have developed rough algorithms for minimizing the cost of various municipal services such as collecting trash, but IoT sensors can improve the services by notifying relevant public works officials when particular trash bins are full. [18] The smart waste management application monitors containers' fill level and status in real time and enables dynamic scheduling and routing of garbage trucks in the city.

Table 4: Smart Waste Management Characteristics and Network Slice Type

Devices Used	Key Characteristics	Network Slice Type
Smart waste bin with wireless ultrasonic fill-level sensors and other indicators such as temperature and tilt within waste container.	Latency: best effort Data rate: very low Availability: best effort Mobility: fixed position Density: low	ММТС



Smart Waste Pickup



Smart Waste Pickup

Smart waste pickup systems enable tracking of the real-time location of waste bins or portable toilets. Once data related to fill rates and temperatures of the smart bins/toilets are collected, sensors relay the exact location and other waste related information of the bins in question so waste management can send text messages to nearby garbage collectors for collection/emptying before harmful carbon emissions are released. [19]

Table 5: Smart Waste Pickup Characteristics and Network Slice Type

Devices Used	Key Characteristics	Network Slice Type
Portable waste bin or portable toilets enabled with GNSS.	Latency: best effort Data rate: very low Availability: best effort Mobility: fixed position Density: low	mMTC

Smart Street Lighting



Smart Street Lighting

Cities are using IoT-enabled street lighting to improve their citizens' quality of life, increase revenues, cut costs, and support the deployment of a range of smart city applications. Smart street lighting enables city officials to increase and decrease street lighting illumination levels at different times of the day or night in response to weather events. Cities can use it to develop "follow-me" strategies that turn on street lighting only in response to specific pedestrian or vehicular activity, allowing them to reduce their energy costs. They can enable light flashing and sequencing to support traffic and crowd control during special events. Additionally, they can use connected street lighting to improve safety by increasing lighting in high-crime areas and by providing first responders with the ability to increase lighting when they respond to an incident. [20]

Table 6: Smart Street Lighting Characteristics and Network Slice Type

Devices Used	Key Characteristics	Network Slice Type
"Smart" streetlights equipped with light and object detection sensors	Latency: best effort Data rate: very low Availability: medium Mobility: fixed position Density: high	mMTC

Smart Water



Smart Water

Water supply and infrastructure are significant areas of concern as many cities are challenged by access to clean reliable sources of water. The use of IoT technologies may be used to improve urban water supply management. A smart water IoT solution can connect smart devices with faucets and pipelines that are embedded with sensors, actuators, and network connectivity to collect and report real-time information about water consumption, quality, and losses. [21] The solution can initiate alerts in emergency situations and gather data about the incident. Municipalities can sustainably use and reuse water resources through optimized contamination monitoring, leak detection, quality control, and maintenance enabled by smart water IoT solutions.

Table 7: Smart Water Characteristics and Network Slice Type

Devices Used	Key Characteristics	Network Slice Type
 Smart meters that collect granular real-time data across the water grid LED light sensors to monitor water levels in tanks pH sensors, temperature sensors, and turbidity sensors in pipelines and storage and distribution tanks 	Latency: best effort Data rate: very low Availability: best effort Mobility: fixed position Density: low	mMTC
Volume sensors		

Smart Buildings/Homes

Lighting and fire protection, security, intrusion and access control systems, elevators, heating, ventilation, and air conditioning (HVAC) are key components of a smart, connected building. The most common use cases driving initial deployment of smart building solutions focus on efficiency, whether of energy, space, or operations. Smart building applications support operational initiatives of the business, such as decreasing energy consumption and creating a healthier, safer environment.



Smart Buildings/ Homes

Smart HVAC

Smart HVAC

Smart HVAC solutions employ real-time weather data provided by intelligent sensors to regulate temperature automatically. Sensors also monitor building occupancy, and the data is used to make adjustments for building-wide device energy consumption and control comfort settings in offices, labs, conference rooms, and other workspaces. [22] Other sensors are used to continually monitor the environment and trigger alerts if an unsafe condition exists, thus ensuring comfortable and safe working environments.

Table 8: Smart HVAC Characteristics and Network Slice Type

Devices Used	Key Characteristics	Network Slice Type
 Temperature & humidity sensors Volumetric airflow & fluid sensors Mold sensors Occupancy-detecting sensors CO² demand-controlled ventilation (DCV) sensors work with sensors that detect a building's occupancy and adjust ventilation accordingly Light sensors tied to motorized window treatments can pick up on sunlight and adjust window shading during the course of a day 	Latency: best effort Data rate: very low Availability: best effort Mobility: fixed position Density: low	mMTC

Smart Lighting



Smart Lighting

A smart lighting IoT solution uses LED technology that enables luminaires to become digital data nodes on a lighting system network. LEDs can send information and receive commands from software or other digital devices on the network. Sensors detect some type of event or change in the physical environment such as light, temperature, or motion and feed data to a central control system. Software enables control and automation based on different variables within the space. The lighting systems may be integrated with other smart building systems, such as HVAC, to contribute to energy savings. Historical and real-time data is stored and analyzed so that adjustments can be made, and greater efficiencies can be realized. [23]

Table 9: Smart Lighting Characteristics and Network Slice Type

Devices Used	Key Characteristics	Network Slice Type
LED sensors equipped to capture data around ambient light levels, temperature, occupancy, security, performance & energy consumption, and shading during the course of a day	Latency: best effort Data rate: very low Availability: best effort Mobility: fixed position Density: low	mMTC



Smart Access and Security

Smart access and security solutions control access to remote installations from a centralized system and initiates alerts if unauthorized access occurs. Access control provides policy-based smart access to specific areas for designated individuals based on user identity captured from sources such as biometrics and cameras.

Table 10: Smart Access and Security Characteristics and Network Slice Type

Devices Used	Key Characteristics	Network Slice Type
Access card readerBiometrics	Latency: best effort Data rate: very low Availability: medium Mobility: fixed position Density: low	mMTC
Cameras	Latency: best effort Data rate: high Availability: medium Mobility: fixed position Density: low	eMBB



Smart Elevators

Smart Elevators

Smart elevator IoT sensors enable remote monitoring and maintenance capabilities that can provide alerts in advance about when elevator servicing is required, and which issues need attention. An IoT gateway installed on each elevator, with sensors on the elevator car, landing door, and other elevator components, collects data that is then sent to a cloud-based controller to be analyzed. The system initiates alert if abnormal parameters detected.

Table 11: Smart Elevators Characteristics and Network Slice Type

Devices Used	Key Characteristics	Network Slice Type
Sensors in elevator to measure the usage in real time	Latency: best effort Data rate: very low Availability: best effort Mobility: fixed position Density: low	mMTC

Environmental Monitoring

Environmental monitoring, as part of a smart building, is a solution that describes any activities in a building to monitor the quality of an environment, including such things as air quality and carbon dioxide. It is used in the assessments of any risk that to humans and the environment and initiates alerts if dangerous environmental conditions occur.

Table 12: Environmental Monitoring Characteristics and Network Slice Type

Devices Used	Key Characteristics	Network Slice Type
Sensors that monitor a building's air quality (i.e., carbon monoxide and other volatile carbon emission detection)	Latency: best effort Data rate: very low Availability: medium Mobility: fixed position Density: low Safety critical	mMTC

Fire Detection

When fire is detected, the fire protection system triggers actions, such as closing fire shutters, turning on fire sprinklers, and activating notification devices such as horns, strobe lights, and speakers to alertnoccupants. Building sensors send an alarm to the local controller that sends information to a building management system. The management platform will then automatically send the information to corresponding departments and alert personnel by voice messages or SMS.

Table 13: Fire Dectection Characteristics and Network Slice Type

Key Characteristics	Network Slice Type
Latency: high	mMTC
Data rate: very low	
Availability: medium	
Mobility: fixed position	
Density: low	
Safety critical	
	Latency: high Data rate: very low Availability: medium Mobility: fixed position Density: low



Environmental Monitoring Sanitation



Smart sanitation services are another way smart buildings can reduce cost. Connecting sanitation devices with sensors provides the ability to control water flow, paper consumption, air flow for hand drying, and aroma or cleaning chemical sprays on a timer that can be controlled by a single source. [24]

Table 14: Sanitation	Characteristics and	Network Slice Type	e
----------------------	---------------------	--------------------	---

Devices Used	Key Characteristics	Network Slice Type
Sanitation devices connected with sensors	Latency: best effort Data rate: very low Availability: best effort Mobility: fixed position Density: low	mMTC

Traffic Monitoring



Traffic Monitoring

Smart traffic management is a system that gathers data to analyze traffic flows and congestion situations, initiates alerts when accidents occur, and gathers data about incidents. Centrally controlled traffic signals and sensors regulate the flow of traffic in response to specific demand levels. The system allows cities to reduce traffic congestion by smoothing traffic flows and prioritizing traffic in response to demand in real time.

Table 15: Traffic Monitoring Characteristics and Network Slice Type

Devices Used	Key Characteristics	Network Slice Type
 Roadway sensors 	Latency: best effort	mMTC
 Intersection monitoring 	Data rate: low	
sensors	Availability: best effort	
 Speed sensors 	Mobility: fixed position	
	Density: low	
• Traffic cameras	Latency: best effort	eMBB
	Data rate: medium	
	Availability: best effort	
	Mobility: fixed position	
	Density: low	



Smart Public Transport

Smart public transport provides connected solutions for shared passenger transport services such as buses, trains, and ferries. The data from IoT sensors can help to reveal patterns on public transportation usage. Public transportation operators can use this data to enhance traveling experience, punctuality, and achieve higher levels of safety. Smart public transport solutions can combine multiple sources, such as ticket sales and traffic information. [25]

Table 16. Smart Public Transport Characteristics and Network Slice Type		
Devices Used	Key Characteristics	Network Slice Type
• Ticket readers	Latency: best effort	mMTC
 Pass cards readers 	Data rate: very low	
	Availability: best effort	
	Mobility: fixed position and vehicular	
	Density: low	

Table 16: Smart Public Transport Characteristics and Network Slice Type

Urban Package Delivery

Urban package delivery IoT solutions optimize and coordinate package delivery and logistics. Leveraging the GNSS and vehicle sensors, delivery systems analyze possible routes before picking the most optimal path for a driver to take to reduce the overall time spent driving around from delivery to delivery. By maximizing the benefits of IoT, parcel delivery services will become intelligent and dynamic, decrease unnecessary delivery times, and more efficiently serve customers. [26]

Table 17: Urban Package Delivery Characteristics and Network Slice Type

Devices Used	Key Characteristics	Network Slice Type
 Mobile-enabled IoT sensors Bluetooth beacons Infrared counters or sensors embedded in the pavement, turnstiles 	Latency: best effort Data rate: very low Availability: medium Mobility: fixed position Density: low	mMTC
 Video cameras that aggregate changes to an image to estimate crowd density 	Latency: best effort Data rate: medium Availability: medium Mobility: fixed position Density: low	eMBB

Crowd Management

Smart crowd management refers to the ability to monitor, direct, and manage large groups of people. By providing real-time insight, city administrators, event planners, and public safety authorities can maintain safety, avoid gridlock, and improve the customer experience. Key uses cases include transport hubs, sports and entertainment venues, and retail. [27] Connected motion sensors monitor traffic patterns such that cities and event venues can identify which areas are the busiest and distribute resources accordingly. Sensor data provides crucial insights to guide the location of barriers and street closures and the size and distribution of officers and security guards. Infrared cameras can help track crowd density, giving security teams the ability to react to dangerous situations proactively. [28]



Urban Package

Delivery

Table 18: Crowd Management Characteristics and Network Slice Type

Devices Used	Key Characteristics	Network Slice Type
 Mobile-enabled IoT sensors Bluetooth beacons Infrared counters or sensors embedded in the pavement, turnstiles 	Latency: best effort Data rate: very low Availability: medium Mobility: fixed position Density: low	mMTC
Video cameras that aggregate changes to an image to estimate crowd density	Latency: best effort Data rate: medium Availability: medium Mobility: fixed position Density: low	eMBB



Smart Infrastructure

Essential city infrastructure includes tunnels, bridges, roads, railways, buildings, and utilities. Smart infrastructure monitors the condition of this infrastructure to quantify and define the extent of aging and the consequent remaining design life of infrastructure to ensure resilience and reduce the risk of failure. Proactive monitoring enables maintenance, inspection, and refurbishment of infrastructure assets. [29]

Table 19: Smart Infrastructure	Characteristics and Network Slice Typ	с
--------------------------------	---------------------------------------	---

Devices Used	Key Characteristics	Network Slice Type
Stress sensors	Latency: best effort	mMTC
• Various mechanical sensors	Data rate: very low	
 Roadway sensors 	Availability: low	
-	Mobility: fixed position	
	Density: low	
	Safety critical	

Smart Energy Applications

Smart energy application areas include power generation, transmission, distribution, and the monitoring at the consumer/user end. These applications enable real-time data analytics, dynamic control, and disruption mitigation, which can be empowered by a variety of IoT technologies.



Smart Grid

The smart grid can be defined as a smart electrical network that combines electrical network and smart digital communication technology. With smart grid applications, smart meters communicate with utility infrastructure about important metrics such as energy usage and electrical quality. The meters are used to control and monitor home appliances and collect information for diagnosis about the utility grid. [30]

Table 20. Smart Grid Characteristics and Network Since Type			
	Devices Used	Key Characteristics	Network Slice Type
	Smart meters	Latency: best effort	mMTC
		Data rate: very low	
		Availability: best effort	
		Mobility: fixed position	
		Density: high	
		Mission critical	

Table 20: Smart Grid Characteristics and Network Slice Type

A Smart transmission grid requires systems that can monitor the health and safety of transmission lines and circuit breakers. These include various combinations of sensors to measure voltage, current, capacitance, humidity, moisture, temperature, time, synchronization, and intelligent electronic devices. These sensors initiate alerts for critical events (e.g., voltage collapse). [30]

Table 21: Smart Transmission Grid Characteristics and Network Slice Type

Devices Used	Key Characteristics	Network Slice Type
Smart transmission grid sensors	Latency: very low Data rate: very low Availability: high Mobility: fixed position Density: low Safety critical	URLLC

Smart control and monitoring sensors are integrated with current fault monitoring circuits to provide more reliable and accurate monitoring of, and response to, outages along the grid. These sensors can provide real-time critical system information, often inductively powered using batteries or energy harvesting systems. [30]

Table 22: Smart Control and Monitoring Sensors Characteristics and Network Slice Type

Devices Used	Key Characteristics	Network Slice Type
Smart control and	Latency: very low	URLLC
monitoring sensors	Data rate: very low	
	Availability: high	
	Mobility: fixed position	
	Density: low	
	Safety critical	

Renewable Energy (Wind, Solar)

The critical applications for renewable energy include monitoring and control. To maximize wind power, it's imperative that the data collected from sensors are analyzed quickly and turned into "actionable insights"—meaning each turbine can adjust its settings accordingly, based on data it receives from the system.



Renewable Energy

A reliable connection to a control center lets a turbine continually assess and account for changes in wind speed, temperature variations, and vibration to best optimize power generation. [31] With IoT-enabled monitoring of solar panels, issues with a particular panel can be easily identified and maintenance teams can be sent immediately, knowing exactly which panel is broken. Wind turbine and solar panel sensors transmit data back to a control center enabling discovery of opportunities to lower maintenance and operating costs.

Table 23: Renewable Energy (Wind, Solar) Characteristics and Network Slice Type

Devices Used	Key Characteristics	Network Slice Type
 Wind turbine sensors to continually assess acceleration, temperature and vibration Irradiance, temperature, humidity sensors, and voltage sensors used to measure photovoltaic (PV) output current and voltage on solar panels 	Latency: best effort Data rate: very low Availability: best effort Mobility: fixed position Density: low Mission critical	mMTC



Smart Oil & Gas

Smart Oil & Gas

For remote surveillance and data acquisition, each wellhead supports a full array of automated data logging, monitoring, and control devices connected via cellular to a distant central control room. Streams of sensor data from drilling and other equipment transmit to metering, processing, and control stations:

- Field and seismic data continuously transmit to an onshore network operations center (NOC).
- The onshore NOC remotely monitors and controls platform equipment.
- Initiates alerts when systems are about to experience a high-pressure situation or any other unsafe issues.[32]

Devices Used	Key Characteristics	Network Slice Type
Types of sensors: remote metering, cathodic protection, gas density, pipeline pressure, custody transfer flow meters, fire/ gas/H2S alarms, tank levels, tank batteries, temperature sensors, control valves, flow monitoring, electricity consumption, structural health & deformation, air pollution [33], [34]	Latency: best effort Data rate: very low Availability: low Mobility: fixed position Density: low Mission critical	mMTC

Table 24: Smart Oil & Gas Characteristics and Network Slice Type

Intelligent Transportation System Applications

Intelligent transportation systems (ITS) use of ITe, sensors, and communications in road transport applications. Using sensing, positioning, mapping, communication, and networks, vehicles can interact directly with each other and with the road infrastructure. This interaction is the domain of Cooperative Intelligent Transport Systems (C-ITS), which allows road users and traffic managers to share information and use it to coordinate their actions. Through this cooperative element, it is expected to improve road safety, traffic efficiency, and comfort of driving, by helping the driver to make the right decisions and adapt to the traffic situation. [35]

Vehicle Safety

Vehicle safety-related services are concerned with real-time safety messages, such as warning messages (e.g., abrupt brake warning message) to reduce the risk of car accidents.

Cooperative awareness is comprised of warnings and increased of environmental awareness, ability to detect location, speed, and heading of surrounding vehicles. Cooperative ITS safety applications rely on a combination of data from in-vehicle sensors and data shared by surrounding vehicles over a wireless link. Examples of safety-related services as defined by 3GPP [36] include:

- Forward collision warning (FCW)
- Control loss warning (CLW)
- Emergency stop
- Emergency vehicle warning
- Queue warning

Table 25: Vehicle Safety Characteristics and Network Slice Type

Devices Used	Key Characteristics	Network Slice Type
Car-embedded sensors (LIDAR and RADAR), video, GNSS, and potentially data from brakes, accelerator,	Latency: moderate [37] Data rate: low Availability: medium for semi- autonomous vehicles, but very high for fully autonomous	V2X
steering wheel, etc.	Mobility: high speed vehicular	
	Density: high	
	Safety critical	

Autonomous Vehicles

With the emergence of autonomous vehicles and automated driving functions, the need for synchronization of the various traffic participants becomes increasingly necessary. Connected vehicles have the potential to cooperate to improve traffic flow on highways, in intersections, in and parking lots, resulting in increased safety. The convergence of V2X communication technologies with advanced sensors inside the vehicle, combined with ubiquitous network connectivity and



/ehicle Safetv



available traffic information data enables cooperative automated driving. Some of the main categories of V2X communication use cases include:

- Cooperative sensing: Exchange of sensor data (e.g., raw sensor data) and object information that increase vehicles environmental perception. [38]
- Cooperative maneuvers: Includes a wide range of use cases (e.g., cooperative collision avoidance, cooperative lane change).
- High-density platooning: Platooning is operating a group of vehicles in a closely linked manner where to maintain distance between vehicles, the vehicles need to share status information such as speed, heading, and intentions such as braking, acceleration, etc. By use of platooning, the distances between vehicles can be reduced, overall fuel consumption is lowered, and the number of needed drivers can be reduced. [39]
- See-through: Real-time exchange of live video images and high throughput sensor data from surrounding cameras. In a typical "see-through" use case scenario, a vehicle following a large truck with limited forward visibility can receive high-quality, real-time video feeds from cameras installed on the trunk or other nearby vehicles to gain visibility. [40]
- Vulnerable road user: Warnings are provided for vulnerable road users (e.g., pedestrians, bicyclists, wheelchair users) to avoid collision with moving vehicles. The use of local communication systems can assist in the detection of a crossing vulnerable road user (VRU) by the use of an intelligent roadside unit that captures the VRU's messages and transmits them to the approaching vehicles. [41]

Devices Used	Key Characteristics	Network Slice Type
To sense the environment, AVs use a combination of sensors:	Latency: low Data rate: low	V2X
 External sensors (e.g., GNSS, cameras, lidar) Internal automotive sensors and actuators (e.g., brakes, steering wheel, accelerator) 	Availability: very high Mobility: high speed vehicular Density: high	
[42, 43]	Safety critical [44, 45]	
Vision-based sensor (e.g., stereo camera)	Latency: moderate Data rate: medium Availability: very high Mobility: high speed vehicular Density: high Safety critical [44, 45]	V2X
Sensors based on radar, visual or infrared technology integrated into the road infrastructure. The sensors detect approaching road users and signal this to the road users by visual and audio warnings.	Latency: moderate Data rate: low Availability: high Mobility: fixed position Density: high Safety critical [44]	V2X

Table 26: Autonomous Vehicles Characteristics and Network Slice Type

Teleoperated driving enables operation of a vehicle by a remote driver.

Table 27: Teleoperated Driving Characteristics and Network Slice Type

Devices Used	Key Characteristics	Network Slice Type
Sensor information (e.g., lidar, radar), vehicle status (e.g., speed), and video streaming images (e.g., two cameras at front and end).	Latency: low	V2X
	Data rate: medium	
	Availability: very high	
	Mobility: high speed vehicular	
	Density: high	
	Safety critical [44, 45]	

Cooperative Traffic Management

It is necessary to establish communication between vehicles, infrastructure, and drivers to improve the quality of traffic management in urban areas. A cooperative approach where these traffic entities exchange information is required to measure and manage traffic flows and congestion, traffic light timing, etc.



Table 28: Cooperative Traffic Management Characteristics and Network Slice Type

Devices Used	Key Characteristics	Network Slice Type
• Smart traffic signal	Latency: best effort	V2X
 Roadside sensors 	Data rate: very low (low for smart signs)	
• Smart signs	Availability: low	
	Mobility: fixed position	
	Density: low	
	Mission critical	

Electronic Toll Collection System

Electronic toll collection (ETC) automates the manual in-lane toll collection process so drivers do not have to stop and pay cash at a toll booth. ETC systems improve efficiency of traffic flow and reduce pollution levels and fuel consumption. [46] ETC system architecture may include wireless sensor nodes for identification of vehicles and vehicle owners, and establishes a communication link to the back end of the system. A central database and the web server are hosted in the cloud, while a mobile application is used for electronic transactions, subscription renewal, notification of toll payments, and for tracking toll payment history. [47]

Another technology used for electronic toll collection on pay-per-use roads is automatic number-plate recognition (ANPR), which uses optical character recognition on images to read vehicle registration plates. Electronic license plates with connectivity to the mobile network may also be used to automatically pay tolls. [48]



Electronic Toll Collection System

Devices Used	Key Characteristics	Network Slice Type
 Wireless sensor nodes Video cameras with ANPR 	Latency: best effort Data rate: very low Availability: best effort Mobility: fixed position Density: low	eMBB
Electronic license plates	Latency: best effort Data rate: very low Availability: best effort Mobility: high speed vehicular Density: high	mMTC

Industrial Automation Applications

Industrial IoT (IIoT) applications use smart sensors and actuators to enhance manufacturing and industrial processes. These applications monitor, collect, exchange, and analyze data to enhance manufacturing and industrial processes. Some of the key IIoT applications include predictive maintenance, manufacturing efficiency, and asset tracking. [49]



Smart Logistics

With connected devices in the supply chain and intelligent asset tracking tools, smart logistics brings end-to-end visibility and improves the way companies transport goods, control inventory and mobile assets, replenish stock, and manage the retail experience. [50] GNSS asset tracking devices operate over cellular networks to ensure that users are always able to see the location of the asset to which the device is attached.

Devices Used	Key Characteristics	Network Slice Type
Temperature, pressure, vibration and ultrasound sensors	Latency: best effort	mMTC
	Data rate: very low	
	Availability: best effort	
	Mobility: fixed position	
	Density: high	





Manufacturing Efficiency

IIoT can enhance operational efficiencies through real-time monitoring of the entire production line for any potential weak spots and remote monitoring of equipment function and manufacturing operations. By leveraging streaming data from sensors, plant operators can assess current conditions and recognize warning signs, reducing the risk of disruption from equipment failures, allowing for an uninterrupted workflow. [51]

Table 52. Manufacturing Enclency Characteristics and Network Silce Type			
Devices Used	Key Characteristics	Network Slice Type	
Sensors embedded in manufacturing equipment	Latency: low Data rate: medium Availability: high Mobility: fixed position Density: high	uRLLC, but has some characteristics of eMBB	

Table 32: Manufacturing Efficiency Characteristics and Network Slice Type

Sensors feed data from the production equipment on the factory floor into factories' analytics systems, tracking everything from access logs to vibrations. This data is aggregated in the cloud and can be used to bring visibility to production facilities, help identify bottlenecks in the manufacturing process, and support better decisions for improvements. For example, production equipment on the factory floor can communicate when quantities are low and order more raw materials to safeguard against the line shutting down, utilizing just-in-time, cost-effective replenishment. [52]

Table 33: Manufacturing Sensors Characteristics and Network Slice Type

Devices Used	Key Characteristics	Network Slice Type
Sensors embedded in manufacturing equipment	Latency: best effort	eMBB
	Data rate: medium	
	Availability: best effort	
	Mobility: fixed position	
	Density: high	

Packaging Efficiency

By using IoT sensors in products and packaging, manufacturers can gain valuable insights into the usage patterns and handling of product from multiple customers. Smart tracking mechanisms can track product deterioration during transit and impact of weather, road, and other environment variables on the product. This tracking also offers packaging efficiency related insights that can be used to re-engineer products and packaging for better performance in both customer experience and packaging costs. [53] Packaging

Efficiency

Table 34: Packaging Efficiency Characteristics and Network Slice Type

Devices Used	Key Characteristics	Network Slice Type
Sensors in products and/or packaging	Latency: best effort Data rate: low Availability: best effort Mobility: pedestrian Density: high	mMTC

Smart Health & Wellness Applications

When connected to the internet, ordinary medical devices can collect invaluable additional data, give extra insight into symptoms and trends, enable remote care, and generally give patients more control over their lives and treatment.





Real-time patient monitoring leverages connected medical devices equipped with sensors that are capable of measuring different parameters such as heart rate, pulse, blood pressure, blood glucose, respiration rate, and body temperature. Sensor data is communicated wirelessly so it can be processed by medical professionals and/or stored for tracking the history of the device user. Gateway devices may be used to aggregate edge medical device sensor data and transmit it to the cloud for further processing/analysis. [54] In the event of a medical emergency, the system can initiate a call to 911 or a specialized medical response service, or contact the doctor if an episode is not life threatening but still requires intervention. The medical professional may require remote control capabilities as well (e.g., infusion pumps). [54]

Devices Used	Key Characteristics	Network Slice Type	
Medical-grade wearables:	Latency: high	URLLC	
• Wearable device worn or placed on a body part to record a particular physiological change (e.g., respiratory rate sensors or blood pressure monitors).	Data rate: low		
	Availability: high		
	Mobility: pedestrian		
	Density: variable		
	Safety critical		
 Any biosensor device for recording data from biological or chemical reactions (e.g., pulse oximeters or spirometers). [55] 			

Table 35: Secure Real-Time Remote Patient Care and Monitoring Characteristics and Network Slice Type

Patient Care & Monitoring



Secure Remote Patient Care and Monitoring - Non-Real-Time

Common clinical data captured by biosensors includes vital signs, weight, blood pressure, oxygen levels, and heart rate. Data is sent to a physician's office via an application installed on the patient's mobile device. Data is stored in a database so the healthcare professional can view the data as a specific instance or as a trend and intervene if necessary.

Table 36: Secure Remote Patient Care and Monitoring - Non-Real-Time	
Characteristics and Network Slice Type	

Devices Used	Key Characteristics	Network Slice Type
Wearable devices with biosensors automated to capture and transmit health data to healthcare providers in a different location for assessment and recommendations. ⁵⁴	Latency: best effort Data rate: medium Availability: best effort Mobility: fixed position Density: high	eMBB

Fall Detection

According to the World Health Organization, fall-related injuries are more common among the elderly and are a significant cause of pain, disability, loss of independence and premature death. Approximately 28-35% of people aged 65 and over fall each year, increasing to 32-42% for those over 70 years of age. [56] Wearable IoT sensor-based methods that alerts when a fall event has occurred can help in securing timely medical attention to avoid serious consequences from a fall.

Table 37: Fall Dectection Characteristics and Network Slice Type

Devices Used	Key Characteristics	Network Slice Type
Wearable equipped with motion sensors, including accelerometers, gyroscopes, magnetometers	Latency: best effort	eMBB
	Data rate: low	
	Availability: high	
	Mobility: pedestrian	
	Density: variable	
	Safety critical	

Personal Fitness

Health and fitness are areas in which wearables play an essential role in facilitating self-management and self-monitoring. Wearable devices record an individual's exercise and health statistics and progress. These devices may cache the gathered data and transfer it when the network is available or according to a predefined schedule.

Table 38: Personal Fitness Characteristics and Network Slice Type

Devices Used	Key Characteristics	Network Slice Type
Wearables equipped with a variety of sensors including 3-axis accelerometer, gyroscope, altimeter, temperature sensor, bioimpedance sensor, optical sensor, GNSS	Latency: best effort Data rate: low Availability: medium Mobility: pedestrian Density: high	eMBB



Fall Detection

Robotic Surgery



Integration of IoT and robotics enable complex operations such as remote surgery. Remote surgery requires real-time high-definition video transmission, low latency, and high-throughput communication capabilities to enable doctors to use surgical robots to perform surgeries on patients even though they are not in the same location. The surgical robots incorporate sensors to relay information or provide image-guided, haptic controls for remote tactile interaction.

Table 39: Remote	Robotic Surge	v Characteristics	and Network	Slice Type
Table 39. Remote	Robolic Surger	y Characteristics	and network	Since Type

Latency: low Data rate: very high Availability: high Mobility: fixed position Density: low Safety critical [57, 58]	uRLLC, but may require high bandwidth
	Data rate: very high Availability: high Mobility: fixed position Density: low

On the remote expert/surgeon side, these applications may require a VR interface in order to provide an immersive sense of experience. [59]

Unmanned Aerial Vehicle (UAV) Applications

UAVs may be used to offer new IoT value-added services when equipped with suitable and remotely controllable machine type communications devices (i.e., sensors, cameras, and actuators). [60] UAV application areas include intelligence, surveillance, and reconnaissance operations, cargo and parcel delivery, internet provision in remote areas, emergency aid, industrial asset monitoring (pipelines), and more. [61]

Command and Control



Command and Control

Command and control (C&C) commands are sent on regular intervals from the ground station to the UAVs. These commands include telemetry, waypoint update for autonomous UAV operation, real time piloting, identity, flight authorization, and navigation database update. [62]

Table 40: Command and Control Characteristics and Network Slice Type

Devices Used	Key Characteristics	Network Slice Type
Drones equipped with mobile	Latency: moderate	V2X
communication link for C&C between the vehicle and a ground control station	Data rate: very low	
	Availability: high	
	Mobility: high-speed vehicular	
	Density: low [63]	

Surveillance and Monitoring

Surveillance UAVs are used by many government organizations, such as police forces, environment agencies (for detection and management of natural events and threats), and border agencies (to detect smuggling and illegal immigrants). [64] Some of the key benefits of using a UAV for surveillance include the ability to rapidly deploy and provide a bird's eye view of an area otherwise difficult to reach, along with the UAV's ability to follow a moving object on the ground. [64]

Surrveillance and Monitoring

Table 41: Surveillance and Monitoring Control Characteristics and Network Slice Type

Devices Used	Key Characteristics	Network Slice Type
Depending on the application, different types of cameras are used for surveillance. Visual cameras are used for capturing images during daylight, while a thermal camera is used for night vision, seeing through smoke or fog, vegetation monitoring, fire and heat detection using infrared patterns, etc. Data may be streamed directly from the UAV via a secure communications channel to a remote central location.	Latency: moderate Data rate: medium [65] Availability: low Mobility: high-speed vehicular Density: low	V2X

Inspections and Surveys

Inspections and surveys are one of the first UAV applications that have been embraced by industries that need to inspect assets that are remote or difficult to reach using a vehicle or are inaccessible because of safety hazards. Some of the potential uses for UAV inspection and survey services include oil and gas pipelines, cooling towers, critical infrastructure, transmitter sites (for TV broadcast and mobile networks), transport infrastructure (e.g., bridges and viaducts), and land mapping (e.g., agricultural fields, quarries). [64]



Inspections and Surveys

Table 42: Inspections and Surveys Control Characteristics and Network Slice Type

Devices Used	Key Characteristics	Network Slice Type
UAV generally carries a video camera and other sensors such as laser scanner, GNSS, gyroscope, accelerometer, and barometer. Streaming the video and other sensor data to a remote location for instant storage, verification, and analysis allows the survey team to gauge whether additional data needs to be collected.	Latency: best effort Data rate: medium Availability: low Mobility: pedestrian to low Density: low	V2X



Goods Deliver

Disaster Response

Goods Delivery

UAVs can deliver parcels and all types of goods to rural areas, as well as within urban areas. Last-mile deliveries using UAVs reduce delivery times and relieve traffic congestion in densely populated cities. Rural areas benefit as they become instantly accessible and connected. UAVs can also be used in agriculture for crop planting and spraying or to deliver medical supplies where the delivery is over a large area that is otherwise difficult to reach. [64]

Table 43: Goods Delivery Characteristics and Network Slice Type

Devices Used	Key Characteristics	Network Slice Type
UAV	Latency: high	V2X
	Data rate: medium	
	Availability: medium	
	Mobility: pedestrian to low	
	Density: low	



Emergency/Disaster Response/Search and Rescue

UAVs can improve the effectiveness of disaster relief and emergency response efforts by enhancing first responder capabilities and providing advanced predictive capabilities and early warnings. [66] UAV systems can aid in many disaster and emergencies, including natural disasters such as storms, heavy snow, floods, earthquakes, tsunamis, and volcanic eruptions, civil disturbances, oil or chemical spills, and urban disasters. These events can make land routes and waterways temporarily inaccessible by terrestrial or marine means and may also interrupt the communication infrastructure, leaving the affected area isolated. UAVs collect real-time data about the scale of the damage caused by the disastrous event and relay information about the disaster zone in real time to the disaster coordination base. By having timely and correct information, first responder agencies can distribute aid supplies effectively and to the places most in need. [64], [66]

Table 44: Emergency/Disaster Response/Search and Rescue Characteristics and Network Slice Type

Devices Used	Key Characteristics	Network Slice Type
If a speaker has been installed in the UAV, voice messages from the disaster coordination base can be delivered to disaster victims via the cellular network, while the voice of victims can be picked up using the microphone mounted on the UAV, and relayed back to the disaster coordination base.	Latency: moderate Data rate: medium Availability: medium Mobility: pedestrian to low Density: low Safety critical	V2X

Communications and Media

UAVs in the media industry are being used mainly to cover news footage in journalism, film movies, and television serials, record events and functions, and for aerial photography. Photographers can use UAVs to document subjects and events in inaccessible or dangerous areas such as war zones and disaster areas where the data and video are live streamed to cover the action live on the ground and in real-time. [64]

Table 45: Communications and Media Characteristics and Network Slice Type

Devices Used	Key Characteristics	Network Slice Type
UAV equipped with a video camera	Latency: moderate Data rate: medium Availability: best effort Mobility: pedestrian to low Density: low	V2X

Public Safety Applications

IoT public safety applications offer numerous benefits including greater situational awareness and improved decision making of first responders, reduction in the response time, and improved response capabilities to emergencies, improved safety of first responders and citizens and security of infrastructure, enhanced prevention and escalation of critical incidents, and extension of notifications to citizens (mass notifications and personalized). [67]

Mission Critical Communications

Mission critical communication services (voice, data, and video) provide public safety responders with highly available, always-on, reliable, and continuous connectivity between dispatch agencies and public safety users, as well as among multiple agencies' users. [68] Communication and Media

Public Safety Applications



Mission Critical Communications

Devices Used	Key Characteristics	Network Slice Type
Smartphones	Latency: low	eMBB
	Data rate: medium	
	Availability: high	
	Mobility: high-speed vehicular	
	Density: low	

Table 46: Mission Critical Communications Characteristics and Network Slice Type

Emergency Response (Police, fire, and emergency medical services)

Emergency

Response

First responder applications use critical communication networks with broadband capabilities and make use of public safety specific devices such as first responder wearables, hazmat suits, and gunshot detectors. IoT sensor data can enhance the safety of first responders. Biometric sensors provide health tracking (heart rate, respirations, EKG, body temperature). [67], [69] Additional sensors enable remote sensing of all types, such as hazmat gases, radiological materials, biohazards, and the amount of air in a firefighter's self-contained breathing apparatus tank. Gunshot wearables can notify first responders when a "man down" vest is pierced. [69]

Table 47: Emergency Response (Police, fire, and emergency medical services)Characteristics and Network Slice Type

Devices Used	Key Characteristics	Network Slice Type
• Body-worn sensors to track the health (heart rate, respirations, EKG, body temperature) and location of responders	Latency: low Data rate: very low Availability: high Mobility: pedestrian	URLLC
• Additional body-worn sensors to detect a bullet impacting an officer's vest or detect the absence of movement that might indicate a crisis condition	Density: low	
 Sensors that will track the amount of air in a firefighters SCBA tank [69] 		
Meters/detectors:		
 Air quality sensors 		
 Gunshot sensors 		
 Radiation detectors, [69] 		

Vehicle-to-infrastructure (V2I) systems help guide first responders to the scene of an emergency by way of the fastest and most direct route. V2I communications allow emergency vehicles to communicate with traffic lights, rail crossings, traffic cameras, and roads to ensure prioritized access. [70]

Table 48: Vehicle-to-Infrastructure Characteristics and Network Slice Type

Devices Used	Key Characteristics	Network Slice Type
Emergency response vehicles equipped with GNSS, V2I	Latency: best effort	eMBB
	Data rate: very low	
	Availability: medium	
	Mobility: high-speed vehicular	
	Density: low	

Images captured by first responders can provide real-time situational awareness back to commanders and headquarters, which assist incident commanders in managing resources. [70]

Table 49: First Responders Imaged Characteristics and Network Slice Type

Devices Used	Key Characteristics	Network Slice Type
High-res video cameras	Latency: low	uRLLC, but may require
	Data rate: medium	high bandwidth
	Availability: high	
	Mobility: pedestrian	
	Density: low	

Law enforcement can use bomb disposal robots for surveillance, to investigate suspicious packages, and to safely detonate explosive devices.

Table 50: Law Enforcement Robots Characteristics and Network Slice Type

Devices Used	Key Characteristics	Network Slice Type
Bomb disposal robot equipped with video cameras and chemical, biological, and nuclear sensors for detection of explosive materials.	Latency: low Data rate: medium Availability: high Mobility: pedestrian	uRLLC, but may require high bandwidth
	Density: low	

Emergency Notification

Early-warning systems leveraging IoT sensors and networks aid in mitigating and preventing loss of life and property caused by severe weather and geologic occurrences. IoT sensors can deliver accurate advance notice of what is likely to be a forest fire, earthquake, volcano, flash flood, avalanche, or tsunami. An IoT-aware crisis communication software solution can automatically issue the appropriate alerts.



Devices Used	Key Characteristics	Network Slice Type
Environment sensors for fire, smoke, water levels, snowfall levels.	Latency: high	mMTC
	Data rate: very low	
	Availability: medium	
	Mobility: fixed position	
	Density: low	

Table 51: Emergency Notification Characteristics and Network Slice Type

Earthquake early-warning systems work by deploying highly sensitive sensors near fault lines. Each sensor has an accelerometer that measures tremors and algorithms that detect earthquakes. When an earthquake is detected, a signal is sent to a server in hundredths of a second. Sensor data is aggregated across the individual devices and processed by computational engines to determine where the earthquake epicenter is located and where damaging seismic waves are headed. [71]

Alerts are issued to the local or regional community when an earthquake event occurs, usually with an indication of the expected severity of the earthquake and an approximate arrival time. Generally, the alert will be issued in the manner of a few, to tens, of seconds before the earthquake reaches the users. This warning time allows for automated systems to shut down services such as elevators, gas supplies, and even transport networks, and allows time for people to take steps to protect themselves.

Table 52: Seismic Monitoring Sensors Characteristics and Network Slice Type

Devices Used	Key Characteristics	Network Slice Type
Seismic monitoring sensors	Latency: low	URLLC
	Data rate: very low	
	Availability: high	
	Mobility: fixed position	
	Density: low	

Surveillance for Critical Infrastructure



Surveillance for Critical Infrastructure

Critical infrastructure assets require high-quality video monitoring to help address remote and perimeter locations, extreme environments, homeland security, and issues with vandalism. Smart surveillance cameras are critical IoT sensors that capture high-level descriptions of the scene and analyze what they see. The cameras require high bandwidth speeds to support a wide variety of applications, including object detection, surveillance, sophisticated movement detection, and facial identification. [72] The system provides live streaming and initiates alerts to operators of detected threats carried out by persons/vehicles.

* 1			
	Devices Used	Key Characteristics	Network Slice Type
	High-resolution smart camera	Latency: high	eMBB
		Data rate: low	
		Availability: medium	
		Mobility: fixed position	
		Density: low	

Table 53: Surveillance for Critical Infrastructure Characteristics and Network Slice Type

Perimeter intrusion-detection systems protect the external perimeter of a facility, control access to restricted areas, and detect and monitor anomalies. Access control includes the control of persons, vehicles, and materials through entrances and exists in a controlled area or premises. [73] By utilizing thermal cameras, facilities can detect intruders from greater distances regardless of light and environmental factors, giving security personnel more time to react and respond. [74] Intrusion alarm systems signal entry or attempted entry of a person or an object into the area or volume protected by the system.

Table 54: Perimeter Intrusion-Detection Systems Characteristics and Network Slice Type

Devices Used	Key Characteristics	Network Slice Type
Contact switch (gate, door, window, fence) Thermal cameras enable detection of intruders from much greater distances [74	Latency: best effort Data rate: very low Availability: medium Mobility: fixed position Density: low	eMBB

Entertainment Applications

By using sensors and actuators, IoT can provide users with highly adaptive and multisensory experiences across entertainment applications.

Gaming

IoT will make games more interactive by using more sensors and smarter gaming equipment. By combining bio-sensing and virtual or augmented reality, video games can enhance the gamer experience by allowing the player to detect people in the game, in real or imaginary worlds. Augmented reality lets the gamer experience the real world in tandem with the game played by using motion capture to interact with surrounding objects and realistic force feedback or haptic input.



Devices Used	Key Characteristics	Network Slice Type
Gaming console control	Latency: low	URLLC
	Data rate: very low	
	Availability: best effort	
	Mobility: fixed position	
	Density: low	
Virtual reality headsets/glasses	Latency" low, latency of rendered image of more than 15 ms can cause motion sickness [75]	eMBB but has low- latency requirements
	Data rate: very high [76]	
	Availability: best effort	
	Mobility: high-speed vehicular	
	Density: low	
Wearable motion controllers	Latency: low	URLLC
(gloves, vests), sensor gaming suits	Data rate: very low	
	Availability: best effort	
	Mobility: high-speed	

Table 55: Gaming Characteristics and Network Slice Type



Ultra-High-Fidelity Media

Multimedia platforms that support UHD video and high-fidelity audio technologies provide a highly immersive viewing experience with ultra-crisp, wide-view pictures with deep contrast and multi-channel sound. [77]

Table 56: Ultra-High-Fidelity Media Characteristics and Network Slice Type

vehicular Density: low

Devices Used	Key Characteristics	Network Slice Type
Portable devices (smartphones,	Latency: high	eMBB
tablets, laptops)	Data rate: medium	
	Availability: best effort	
	Mobility: high-speed vehicular	
	Density: low	
Passive virtual reality headsets/	Latency: low	eMBB but has low-
glasses	Data rate: medium	latency requirements
	Availability: best effort	
	Mobility: high-speed vehicular	
	Density: low	

Asset Management Applications

IoT-enabled, smart asset management solutions, locate and manage any connected asset remotely using sensors in real-time from a centralized, consolidated tracking and monitoring and analytics system.

Automated Asset Traceability and Monitoring

Automated asset traceability and monitoring provides visibility into the locations of company assets, instant notifications to communicate asset arrival time and delivery destinations, and ensures valuable equipment and machineries stay on the required site. Example use cases:

- Hospitals: key and/or critical assets including machineries, equipment, ambulances, patients, instruments, etc.
- Shipping and logistics: shipping, containers, and goods.
- Industrial automation: water meters, offshore drills, and oil & gas tanks.
- Industrial assets: trailers, generators, construction equipment, cars, fleets of trucks, and service vehicles.
- Consumer products: in-transit pharmaceuticals and electronics.[78]

Table 57: Automated Asset Traceability and Monitoring Characteristics and Network Slice Type

Network Shee Type		
Devices Used	Key Characteristics	Network Slice Type
Mobile monitoring and tracking devices equipped with GNSS and other sensors (temperature, humidity, motion, shock, vibration, pressure, light/ darkness) to monitor condition of the asset	Latency: best effort Data rate: very low Availability: best effort Mobility: high-speed vehicular Density: low	mMTC
 Bluetooth low-energy (BLE) beacons Typical uses: Warehouses: automatic inventory of assets Indoor positioning: tracking assets' location automatically [79] 	Latency - best effort Data rate - very low Availability - best effort Mobility - fixed position Density - low	mMTC
 RFID readers (e.g., handheld) Typical uses: Warehouses: tracking assets that are packaged or inside a container Hospitals: tracking asset locations automatically within a limited distance range [79] 	Latency: best effort Data rate: very low Availability: low Mobility: pedestrian Density: low	mMTC



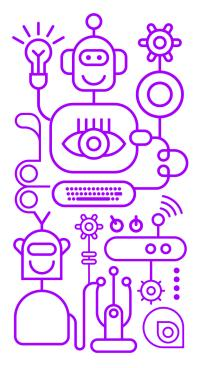
Asset Management Applications



04

Findings and Recommendations

"Defining a sufficient number of standardized network slice types is essential as customers will expect the same level of service no matter where they are. With the addition of the recommended HMTC slice definition, the resulting standardized slice types should address the most commonly used services and associated performance characteristics."



The objective of our analysis was to determine if additional network slice types are needed to support the varied IoT applications and devices that will connect to the network. Standardized definitions for the most commonly used slice types provide a mechanism for enabling roaming, as well as global interoperability for network slicing across network operators.

For our initial analysis, we assessed the performance requirements for IoT devices and applications against the three standardized slice types eMBB, URLLC, and mMTC. We determined that these three standardized network slices were insufficient. During the period of our study, 3GPP defined an additional slice type, V2X, that was incorporated into our analysis. This slice addresses the requirements of V2X applications, including ultra-low latency, high-bandwidth, highly reliable communication, high mobility, and high density. The V2X slice type also meets the performance requirements of the rapidly growing number of UAV applications requiring high mobile broadband data rates, low latency, large system capacity, and robust reliability. With the addition of the V2X slice, our analysis shows that the majority of the IoT applications and devices we examined generally map to the four currently defined slice types.

Ultimately, a smaller subset of the applications and devices were found to exhibit characteristics across multiple slices that were not a perfect match to the currently defined four standardized slice types. As a result, we are recommending consideration of an additional standardized slice type to address the performance requirements for this subset, which encompasses use cases across industrial automation, robotic surgery, and public safety. Industrial automation use cases are emerging requiring time-critical communication along with collaborative functions of robots, wearables on the manufacturing floor, and augmented reality. These functions require the transfer of large data (3D models, sizeable historical data sets, etc.) for fast intervention, maintenance, or assembly tasks. [80] Remote robotic surgery applications make use of multimodal communications, such as video, audio, and haptics, and demand a high data rate to facilitate good-quality and fast visual feedback. [81] Critical public safety applications using real-time video surveillance require high throughput and low latency to ensure high quality of service for the video stream.

The proposed new network slice type, High-Performance Machine-Type Communications (HMTC), would be defined by the key performance characteristics common to the applications in the above subset, including low latency, high availability, and high data rates. Although similar to the characteristics of the newly defined V2X slice, no mobility or sidelink is required. Below are the key performance characteristics that would typify the HMTC slice:

Table 58: High-Performance Machine-Type Communications (HMTC) Slice Characteristics and Values


Performance Characteristic	Range of Values
Latency	Low (<10 ms)
Data rate	High-very high (>50 Mbps)
Availability	High (95-99.999%)
Mobility	Fixed position
Density per km	Low (<1000)
Criticality	Mission/safety critical

5G is envisioned to support a wide range of IoT verticals with a diverse set of performance and service requirements. Network slicing is a key component of the 5G architecture, enabling network operators to expand their customer base and offer new, differentiated services. Through network slicing, operators can allocate their network resources based on a precise set of performance requirements. Defining a sufficient number of standardized network slice types is essential as customers will expect the same level of service no matter where they are. With the addition of the recommended HMTC slice definition, the resulting standardized slice types should address the most commonly used services and associated performance characteristics. Providing this broader set of standard slice types ensures roaming support, as well as global interoperability for network slicing across network operators.

05

References

- STRATEGY ANALYTICS. [Online] 2019. [Cited: May 19, 2019.] https://news.strategyanalytics.com/press-release/iot-ecosystem/ strategy-analytics-internet-things-now-numbers-22-billion-devices-where.
- 2. NGMN Alliance. 5G white paper. [Online] February 2015. https://www.ngmn.org/ uploads/media/NGMN 5G White Paper V1 0.pdf.
- Hegde, Zenobia. Unlocking smart core network slicing for IoT and MVNOs. [Online] 2018. https://www.vanillaplus. com/2018/03/19/36947-unlocking-smart-core-network-slicing-iot-mvnos/.
- 4. 3GPP TS 23.501: 3rd Generation Partnership Project; Technical Specification Group Services and System Aspects; System Architecture for the 5G System; Stage 2.
- 5. Popovski, P., et al. Deliverable D6.6 Final Report on the METIS 5G System Concept and Technology Roadmap. [Online] [Cited: May 17, 2018.] https:// metis2020.com/wp-content/uploads/deliverables/METIS_D6.6_v1.pdf.
- A. Weber, P. Agyapong, T. Rosowski, G. Zimmerman, M. Fallgren, S. Sharma, A. Kousaridas, C. Yang, I. Karls, S. Singh, Y. Yang, P. Marsch, M. Maternia, P. Rost, M. Shariat, M. Tesanovic, D. Martín-Sacristán, J. F. Monserrat, J Lianghai. Performance evaluation framework. s.l. : Mobile and wireless communications Enablers for the Twenty-twenty Information Society-II, 2016. METIS-II/D2.1.
- 5G-PPP White Papers/Empowering Vertical Industries. 5G-PPP. [Online] 2016. [Cited: August 5, 2019.] https://5g-ppp.eu/wp-content/uploads/2016/02/ BROCHURE_5PPP_BAT2_PL.pdf.
- Blog The 4 Device Types in the Internet of Things, from a Data Perspective. Data Science Central. [Online] June 2, 2016. [Cited: August 5, 2019.] https://www.datasciencecentral.com/profiles/blogs/ the-4-device-types-in-the-internet-of-things-from-a-data.
- Internet of Things (IoT) National Institute. American Bar Association. [Online] 2016. [Cited: August 5, 2019.] https://www.americanbar.org/content/dam/aba/ events/cle/2016/03/ce1603iot/ce1603iotcor.authcheckdam.pdf.
- Survey of radio resource management issues and proposals for energy-efficient cellular networks that will cover billions of machines. Qipeng Song, Loutfi Nuaymi, Xavier Lagrange. s.l.: EURASIP Journal onWireless Communications and Networking, 2016, Vol. 2016.
- 5G Forum. 5G Vision, Requirements, and Enabling Technologies . Scrib. [Online] 2016. [Cited: August 5, 2019.] https://www.scribd.com/ document/383830051/5G-Vision-Requirements-and-Enabling-Technologies-1.
- Priority Capabilities in LTE Supporting National Security and Emergency Preparedness Next Generation Network Priority Services. Carol-Lyn Taylor, David Nolan, Stan Wainberg. Waltham, MA : 2013 IEEE International Conference on Technologies for Homeland Security, 2013.
- 13. 3GPP TS 23.203: 3rd Generation Partnership Project; Technical Specification Group Services and System Aspects; Policy and charging control architecture.
- 14. Diego Mendez, Ioannis Papapanagiotou, Baijian Yang. Internet of Things: Survey on Security and Privacy. s.l. : Purdue University, 2017. arXIV:1707:01879v2.



- Nusraty, Weiss. A SUMMARY OF THE RECENTLY INTRODUCED "INTERNET OF THINGS (IOT) CYBERSECURITY IMPROVEMENT ACT OF 2017". Inside Privacy. [Online] August 2017. [Cited: August 15, 2019.] https://www.insideprivacy.com/ data-security/cybersecurity/a-summary-of-the-recently-introduced-internet-ofthings-iot-cybersecurity-improvement-act-of-2017/.
- McKinsey & Company. Smart city technology for a more liveable future | McKinsey Global Institute. [Online] June 2018. [Cited: July 12, 2019.] https:// www.mckinsey.com/industries/capital-projects-and-infrastructure/our-insights/ smart-cities-digital-solutions-for-a-more-livable-future.
- Jasani, Mahil. HackerNoon. [Online] January 27, 2019. [Cited: July 12, 2019.] https://hackernoon.com/ how-much-will-smart-parking-solutions-improve-in-2019-fa1bac32cb77.
- Waste Management System Based On IoT. Suryawanshi, Sapna, et al. 003, 2018, International Research Journal of Engineering and Technology (IRJET), Vol. 05, p. 1835.
- R, Supriya. Dataquest. [Online] November 12, 2018. [Cited: July 12, 2019.] https://www.dqindia.com/ smart-waste-management-solutions-iot-can-rid-us-overflowing-garbage-bins/.
- 20. Marcotorchino, Remy. IIoT World. [Online] [Cited: July 12, 2019.] https://iiot-world.com/smart-cities/ connected-street-lighting-a-strong-foundation-for-a-smart-city/.
- 21. Kaza, Nikhil. Smart Water Management and Internet of Things. [Online] 2018. [Cited: July 12, 2019.] https://sia.planning.unc.edu/project/smart-water-iot/.
- 22. Pelino, Michele and Hewitt, Andrew. IoT Smart Building Solutions Transform The Workplace Look Beyond Efficiency And Use The IoT To Boost Worker Experience And Productivity. [Online] Forrester, August 16, 2016. [Cited: June 24, 2019.] Forrester.com.
- 23. LEDinside. [Online] April 13, 2018. [Cited: July 17, 2019.] https://www.ledinside. com/news/2018/4/5_tips_for_choosing_a_smart_lighting_iot_platform.
- 24. Dykas, Bill. Telit Blog Benefits of Smart Building Automation with IoT. [Online] February 5, 2018. [Cited: April 18, 2018.] https://www.telit.com/blog/ smart-building-automation-benefits/.
- 25. Grizhnevich, Alex. ScienceSoft CIO Blog IoT for smart cities: Use cases and implementation strategies. [Online] May 3, 2018. [Cited: July 24, 2019.] https://www.scnsoft.com/blog/iot-for-smart-city-use-cases-approaches-outcomes.
- 26. Downey, Mike. parcelindustry.com/ The Top Six Ways Cities Are Dealing with the Delivery Boom. [Online] August 2, 2017. [Cited: July 23, 2019.] https://parcelindustry.com/article-4927-The-Top-Six-Ways-Cities-Are-Dealing-with-the-Delivery-Boom.html.
- 27. GSMA. GSMA Smart Cities Guide: Crowd Management. [Online] August 2016. https://www.gsma.com/iot/gsma-smart-cities-guide-crowd-management/.
- Coolfire Solutions Blog HOW TO IMPROVE YOUR CROWD CONTROL STRATEGY WITH SMART CROWD MONITORING. [Online] February 19, 2019. [Cited: July 23, 2019.] https://www.coolfiresolutions.com/blog/ crowd-control-smart-crowd-monitoring/.
- 29. Mair, R. How Will City Infrastructure and Sensors be Made Smart? [Online] Foresight, Government Office for Science, London, UK, August 2015. [Cited: July 24, 2019.] https://www.gov.uk/government/publications/ future-of-cities-smart-infrastructure.
- 30. Powel. Sensors, sensors everywhere? [Online] 2018. https://www.powel.com/ about/feature_stories/sensors-and-the-iot/.
- 31. Froese, Michelle. Windpower Engineering & Development Talking with turbines through the Internet of Things. [Online] April 19, 2016. [Cited: July 22, 2019.] https://www.windpowerengineering.com/connectivity/ wind-farm-controls-networks/talking-turbines-internet-things/.

- tait communications. White Paper: Communicating in the Digital Oilfield Part 2. [Online] 2015. [Cited: July 23, 2019.] https://www.taitradio.com/__data/assets/ pdf_file/0008/156059/Communicating-in-the-Digital-Oilfield-Part-2_v1_WEB.pdf.
- Boman, Karen. Rigzone News Internet of Things Technologies Could Transform Oil, Gas Industry. Rigzone. [Online] September 1, 2014. [Cited: October 16, 2018.] https://www.rigzone.com/news/oil_gas/a/134738/ Internet_of_Things_Technologies_Could_Transform_Oil_Gas_Industry.
- 34. Oil and Gas. waviot. [Online] [Cited: August 8, 2019.] https://waviot.com/iot/ solutions/industrial/oil-and-gas.
- 35. European Commission Mobility and Transport. Intelligent transport systems -Cooperative, connected and automated mobility (CCAM). [Online] November 2016. [Cited: July 25, 2019.] https://ec.europa.eu/transport/themes/its/c-its_mt.
- 36. 3GPP. Study on LTE support for V2X services, TR 22.885 V14.0.0, Dec. 2015.
- Latency of Cellular-Based V2X: Perspectives on TTI-Proportional Latency and TTI-Independent Latency. KWONJONG LEE, JOONKI KIM, YOSUB PARK, HANHO WANG, AND DAESIK HONG. s.l. : IEEE Access, 2017, Vol. Volume 5.
- 5G-PPP White Papers. 5G-PPP. [Online] 2015. [Cited: August 8, 2019.] https://5gppp.eu/wp-content/uploads/2014/02/5G-PPP-White-Paper-on-Automotive-Vertical-Sectors.pdf.
- 39. 3GPP. Study on enhancement of 3GPP Support for 5G V2X Services, TR 22.886 V.16.2.0, Dec. 2018.
- Cellular V2X Communications Towards 5G 5G Americas. [Online] March 2018. [Cited: July 10, 2019.] http://www.5gamericas.org/ files/9615/2096/4441/2018_5G_Americas_White_Paper_Cellular_V2X_ Communications_Towards_5G__Final_for_Distribution.pdf.
- 41. David Carels, Wim Vandenberghe, Ingrid Moerman, Piet Demeester. Architecture for vulnerable road user collision prevention system (VRU-CPS), based on local communication. October, 2011.
- 42. James M. Anderson, Nidhi Kalra, Karlyn D. Stanley, Paul Sorensen, Constantine Samaras, Oluwatobi A. Oluwatola. Autonomous Vehicle Technology: A Guide for Policymakers. Santa Monica, CA : RAND Corporation, 2016. https://www.rand. org/pubs/research_reports/RR443-2.html.
- 43. Internet of Vehicles and Autonomous Connected Car Privacy and Security Issues. Joy, J. and Mario Gerla. s.l. : 2017 26th International Conference on Computer Communication and Networks (ICCCN), 2017.
- A. Fernandez, A. Servel, J. Tiphene, M. Fallgren, W. Sun, N. Brahmi, E Ström, T. Svensson, D. Bernardez, J. Alonso-Zarate, A. Kousaridas, M. Boban, M. Dillinger, M. Condoluci, T. Mahmoodi, Z. Li, J. Otterbach, M.Lefebvre, G. Vivier, T. Abbas, P. Wingård. Deliverables. 5G CAR 5G Communication Automotive Research and innovation. [Online] August 31, 2017. [Cited: August 8, 2019.] https://5gcar.eu/wp-content/uploads/2017/05/5GCAR_D2.1_v10.pdf.
- 45. Mate Boban, Apostolos Kousaridas, Konstantinos Manolakis, Joseph Eichinger, Wen Xu. Use Cases, Requirements, and Design Considerations for 5G V2X. 2017. arXiv:1712.01754v1 [cs.NI].
- 46. Report ITU-R M.2445-0, "Intelligent transport systems (ITS) usage". 2018.
- 47. A Framework for Electronic Toll Collection in Smart and Connected Communities. Segun I. Popoola, Oluwafunso A. Popoola, Adeniran I. Oluwaranti, Joke A. Badejo, Aderemi A. Atayero. San Francisco : s.n., 2017. Proceedings of the World Congress on Engineering and Computer Science 2017 Vol II WCECS 2017.
- Davies, Alex. DO YOU NEED A DIGITAL LICENSE PLATE? ONE STARTUP THINKS SO. WIRED. [Online] January 21, 2019. [Cited: August 8, 2019.] https://www.wired. com/story/digital-license-plates/.
- 49. Rouse, Margaret. TechTarget IoT Agenda industrial internet of things (IIoT). [Online] March 2019. https://internetofthingsagenda.techtarget.com/definition/ Industrial-Internet-of-Things-IIoT.

- 50. ARM Glossary What is Smart Logistics? [Online] https://www.arm.com/ glossary/smart-logistics.
- Ciraldo, Jen. Beekeeper Blog How IIoT Maximixes Manufacturing Efficiency. [Online] https://blog.beekeeper.io/ how-iiot-maximixes-manufacturing-efficiency/.
- 52. Calderone, Len. Manufacturing Tomorrow The Connected Factory. [Online] January 9, 2018. https://www.manufacturingtomorrow.com/article/2018/01/ the-connected-factory/10819/.
- Infinite Uptime 7 Uses, Applications & Benefits of Industrial IoT in Manufacturing. [Online] July 31, 2018. [Cited: July 29, 2019.] https://infiniteuptime.com/blog/industrial-iot-in-manufacturing/.
- 54. Smart Mobile Healthcare System based on WBSN and 5G. Farah Nasri, Abdellatif Mtibaa. No. 10, s.l. : (IJACSA) International Journal of Advanced Computer Science and Applications, 2017, Vol. Vol. 8.
- 55. Ashok Vegesna, Melody Tran, Michele Angelaccio, Steve Arcona. Remote Patient Monitoring via Non-Invasive Digital Technologies: A Systematic Review. s.l. : Mary Ann Liebert, Inc., 2017.
- 56. Falls Prevention in Older Age. World Health Organization. [Online] [Cited: July 31, 2019.] https://www.who.int/ageing/projects/falls_prevention_older_age/en/.
- 57. Analysis of QoS Requirements for e-Health Services and Mapping to Evolved Packet System QoS Classes. Lea Skorin-Kapov, Maja Matijasevic. s.l. : International Journal of Telemedicine and Applications, 2010, Vols. Volume 2010, Article ID 628086. doi:10.1155/2010/628086.
- 58. Maria A. Lema, Andres Laya, Toktam Mahmoodi, Maria Cuevas, Joachim Sachs, Jan Markendahl and Mischa Dohler. Business Case and Technology Analysis for 5G Low Latency Applications. 2017. arXiv:1703.09434v1.
- SF Follow-on Workshop on Ultra-Low Latency Wireless Networks November 3-4, 2016. National Science Foundation. [Online] November 2016. [Cited: July 31, 2019.] http://inlab.lab.asu.edu/nsf/files/WorkshopReport-2.pdf.
- 60. Low-Altitude Unmanned Aerial Vehicles-Based Internet of Things Services: Comprehensive Survey and Future Perspectives. Naser Motlagh, Tarik Taleb, Osama Arouk. No. 6, s.l. : IEEE INTERNET OF THINGS JOURNAL, 2016, Vol. Volume 3.
- 61. Drones. GSMA. [Online] February 2018. [Cited: August 8, 2019.] https://www.gsma.com/iot/mobile-enabled-unmanned-aircraft/.
- 62. Wireless and Satellite Systems, 10th EAI International Conference, WiSATS 2019, Proceedings Part II. Min Jia, Qing Quo, Weixiao Meng. Harbin, China : ICST Institute for Computer Sciences, Social Informatics and Telecommunications Engineering, 2019. ISSN 1867-8211.
- 63. 3GPP TR 36.777 V15.0.0: 3rd Generation Partnership Project; Technical Specification Group Radio Access Network; Study on Enhanced LTE Support for Aerial Vehicles (Release 15).
- 64. Drones. GSMA Internet of Things. [Online] February 2018. [Cited: July 31, 2019.] https://www.gsma.com/iot/.../Mobile-Enabled-Unmanned-Aircraft-web.pdf.
- 65. Survey on Unmanned Aerial Vehicle Networks for, Civil Applications: A Communications Viewpoint. Samira Hayat, Evs en Yanmaz, and Raheeb Muzaffar. No, 4, s.l. : IEEE COMMUNICATIONS SURVEYS & TUTORIALS,, 2016, Vol. Volume 18.
- 66. DeBusk, Wesley M. NASA.gov. [Online] April 2009. [Cited: July 31, 2019.] https:// ntrs.nasa.gov/archive/nasa/casi.ntrs.nasa.gov/20090036330.pdf.
- 67. Lazaros Karagiannidis, Omar Elloumi. Blog: Challenges and opportunities in connecting IoT and public safety. AIOTI Alliance for Internet of Things Innovation. [Online] June 17, 2019. [Cited: July 31, 2019.] https://aioti.eu/wpcontent/uploads/2019/06/The-missing-link-between-IoT-and-public-safety_ FINAL.pdf.

- SAFECOM and Cybersecurity and Infrastructure Security Agency (CISA). Department of Homeland Security. [Online] January 2019. [Cited: July 31, 2019.] https://www.dhs.gov/sites/default/files/publications/Public_Safety_ Communications_Evolution_FINAL_01222019_508C.pdf.
- 69. Christian Militeau, Intrado. M2M and the Internet of Things (IoT) The impact on Public Safety . APCO International Emerging Technology Forum. [Online] November 2015. [Cited: July 31, 2019.] https://techforum.apcointl.org/wpcontent/uploads/2D-Militeau-M2M.pdf.
- 70. Germundson, Brenda. CiscoPublicSafety Series: Redefining Public Safety and Justice through IoE. Cisco Blogs. [Online] October 2014. [Cited: August 1, 2019.] https://www.nascio.org/events/sponsors/vrc/Public%20Safety%20Justice%20 and%20the%20Internet%20of%20Everything.pdf.
- 71. Armitano, Robert. Huffpost.com. IoT Provides Affordable Earthquake Early Warning to Communities. [Online] May 17, 2017. [Cited: August 1, 2019.] https:// www.huffpost.com/entry/iot-provides-affordable-e_b_10055446.
- 72. W. Wolf, B. Ozer, T. Lv. Smart cameras as embedded systems. Computer. 2002, Vol. vol. 35, no. 9.
- 73. Use Cases. IoT ONE. [Online] [Cited: August 1, 2019.] https://www.iotone.com/ usecase/perimeter-security-access-control/u24.
- Dumpert, Dwight. Video Surveillance How to Offer Thermal Cameras as Key Intrusion Detection Technology. Security Sales & Integration. [Online] July 25, 2017. [Cited: August 1, 2019.] https://www.securitysales.com/surveillance/ thermal-intrusion-detection-technology/.
- Mohammed S. Elbamby, Cristina Perfecto, Mehdi Bennis, and Klaus Doppler. Towards Low-Latency and Ultra-Reliable Virtual Reality. 2018. arXiv:1801.07587v1 [cs.IT].
- Qualcomm. Augmented and Virtual Reality: the First Wave of 5G Killer Apps. [Online] February 2017. [Cited: August 15, 2019.] https://www.qualcomm.com/ media/documents/files/augmented-and-virtual-reality-the-first-wave-of-5gkiller-apps.pdf.
- 5G PPP White Papers. 5G PPP The 5G Infrastructure Public Private Partnership. [Online] January 19, 2016. [Cited: August 1, 2019.] https://5g-ppp.eu/wp-content/ uploads/2016/02/5G-PPP-White-Paper-on-Media-Entertainment-Vertical-Sector. pdf.
- 78. Internet of Things Asset Management. AT&T Business. [Online] [Cited: August 1, 2019.] https://www.business.att.com/categories/asset-management.html.
- Junilla, Anni. 5+1 Asset Tracking Technologies: Which One to Use for Your Business? trackinno. [Online] June 21, 2017. [Cited: August 1, 2019.] https:// trackinno.com/2017/06/21/asset-tracking-technologies/.
- White Papers. 5G-PPP. [Online] October 2015. [Cited: August 6, 2019.] https://5g-ppp.eu/wp-content/uploads/2014/02/5G-PPP-White-Paper-on-Factories-of-the-Future-Vertical-Sector.pdf.
- Qi Zhang, Jianhui Liu, and Guodong Zhao. Towards 5G Enabled Tactile Robotic Telesurgery. 2018. arXiv:1803.03586v1.

Appendix

IoT Categorization Matrix

https://www.atis.org/01_topsc/iot-categorization/docs/IoT-CAT-2019-00048R001.xlsx